

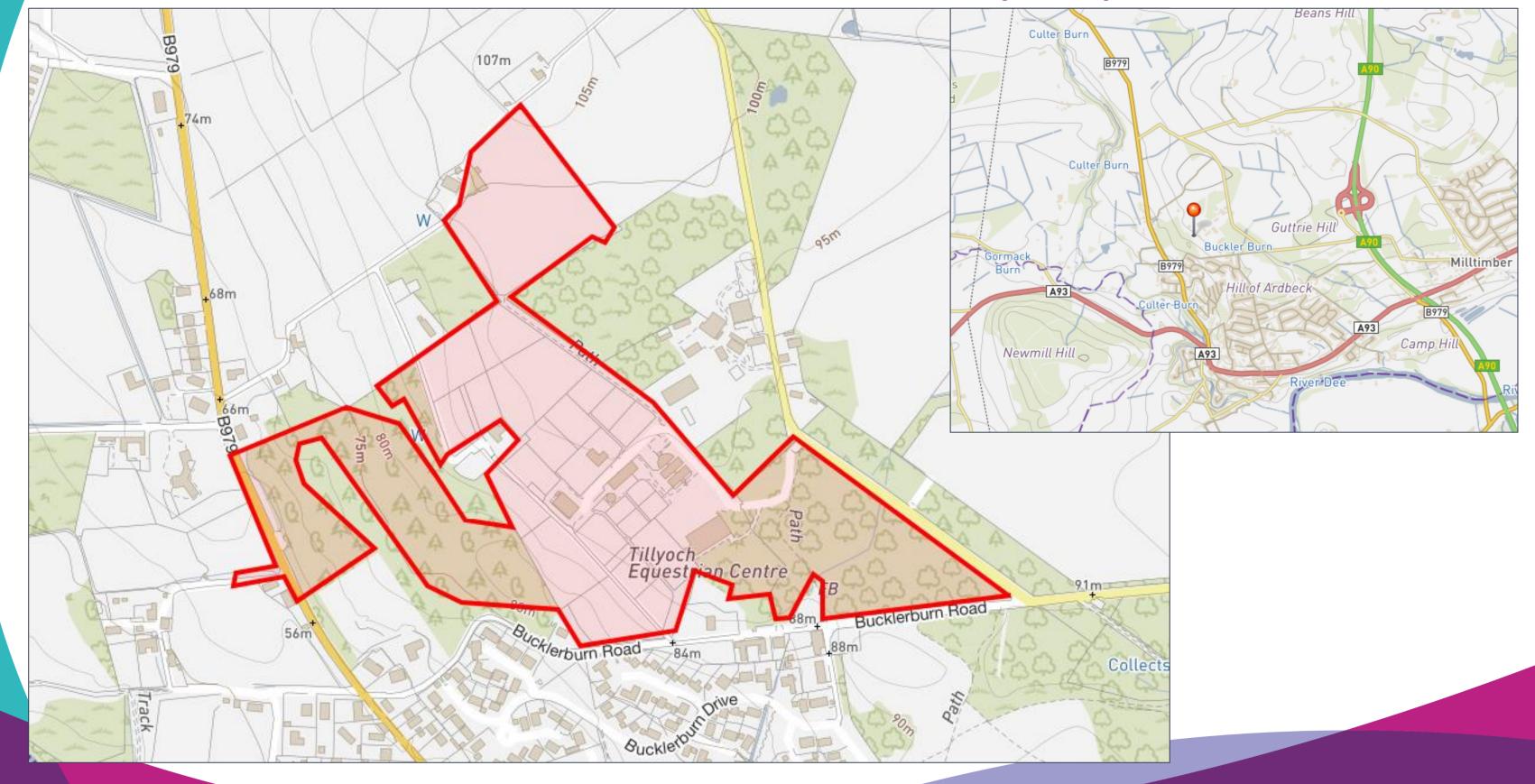


Residential development (circa 250 units) with associated infrastructure, open space, landscaping and community facilities

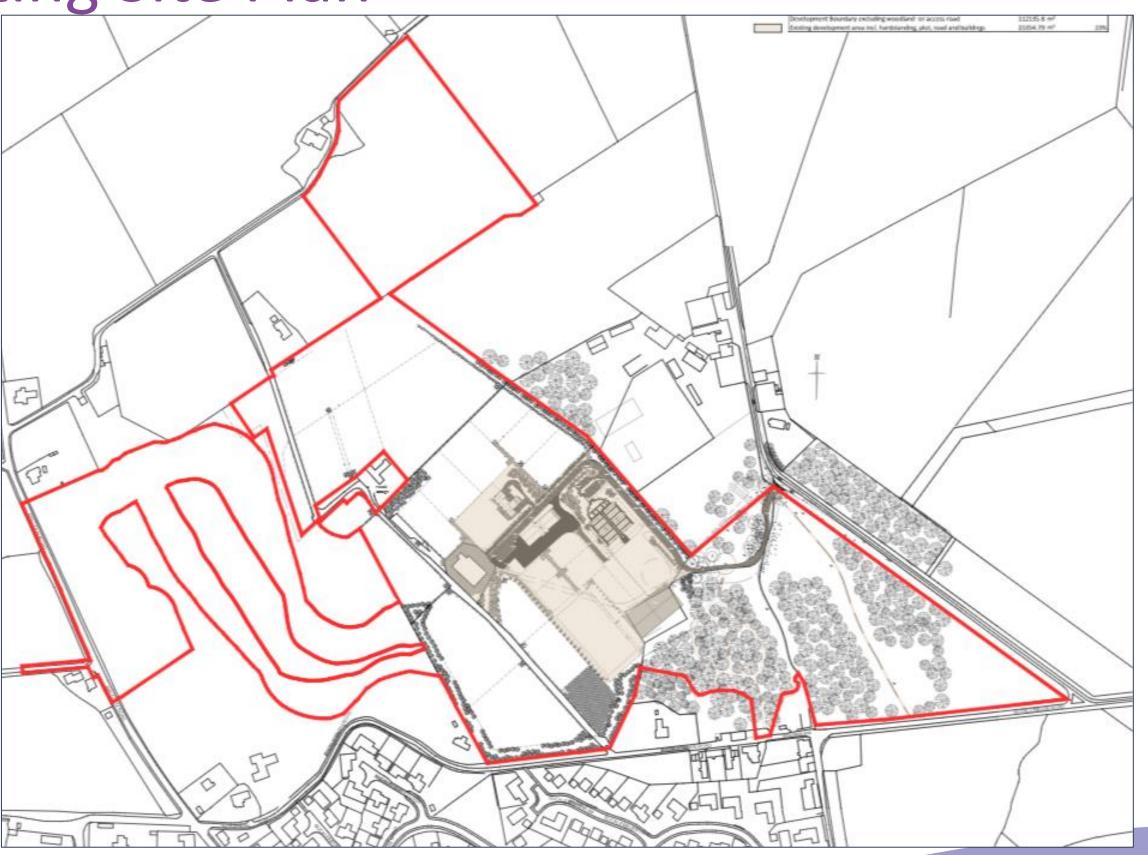
Land at Tillyoch, Peterculter

Planning Permission in Principle - 211699/PPP

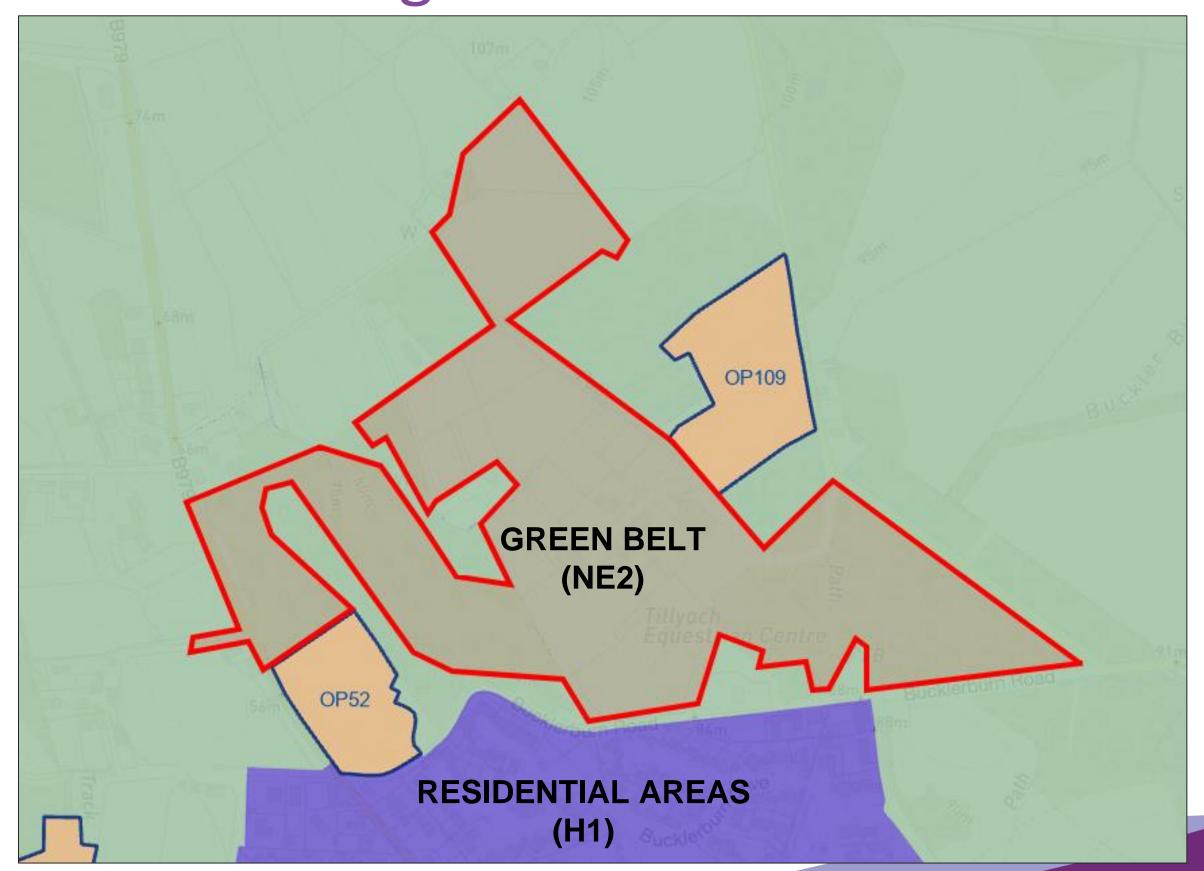
## Location – Local & Wider Context (GIS)



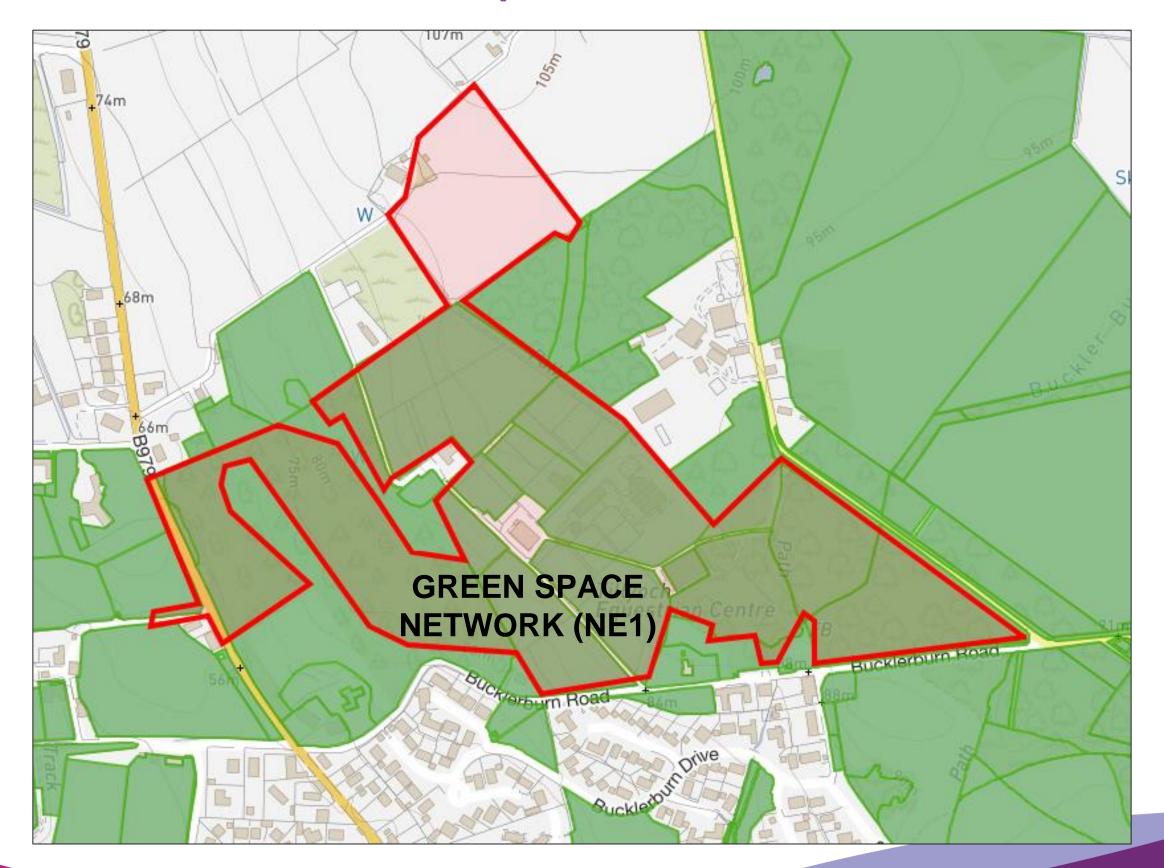
Existing Site Plan



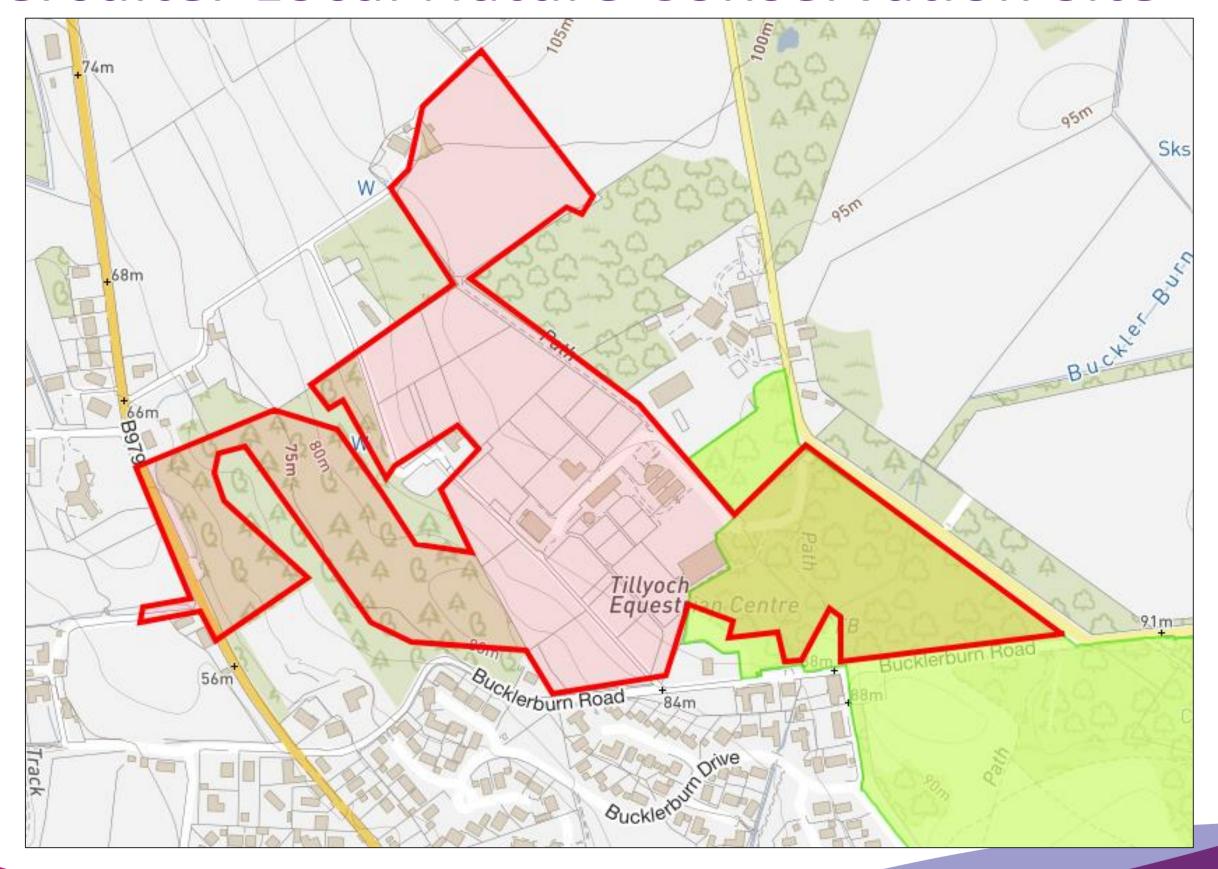
# 2017 ALDP - Zoning



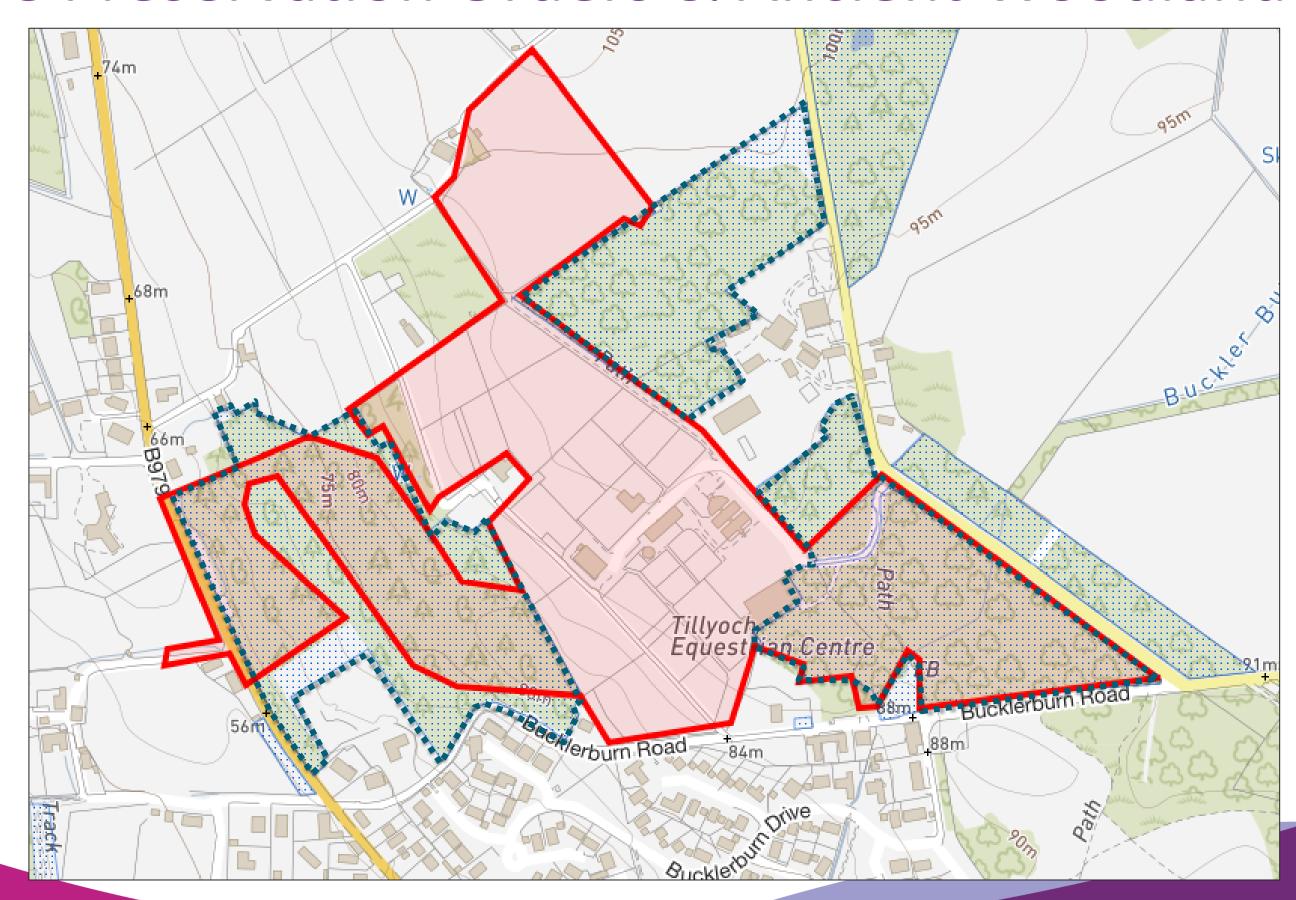
# 2017 ALDP – Green Space Network



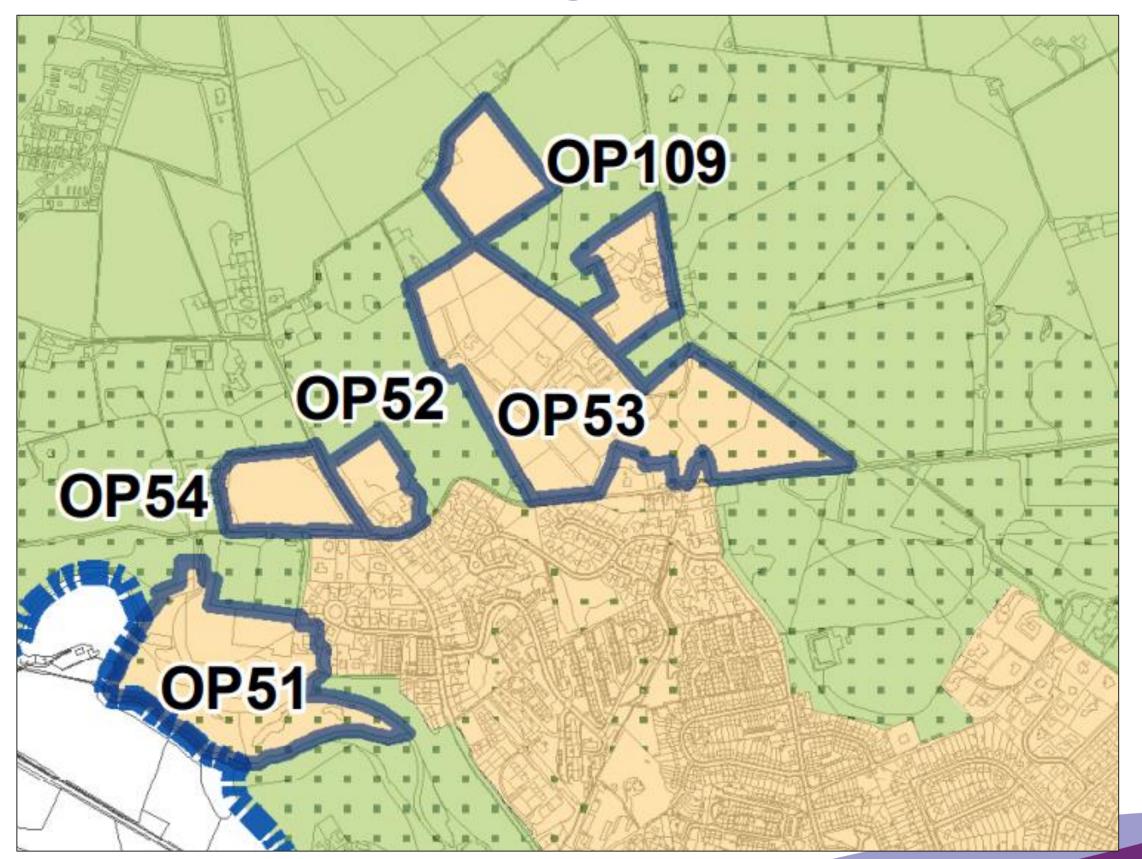
#### Peterculter Local Nature Conservation Site



#### Tree Preservation Orders & Ancient Woodland



# Proposed ALDP – Zoning



# Proposed Indicative Site Plan



### Site Photos – Malcolm Road



Looking north



Looking south

# Site Photos – from existing path

Looking west from the site towards woodland



Looking east from the site towards existing dwellings



## Aerial Image looking northeast - Location of Access Road



Image from Google

# Aerial Image looking north -

Location of Residential Development



# Aerial Image — Peterculter LNCS



Image from Google

